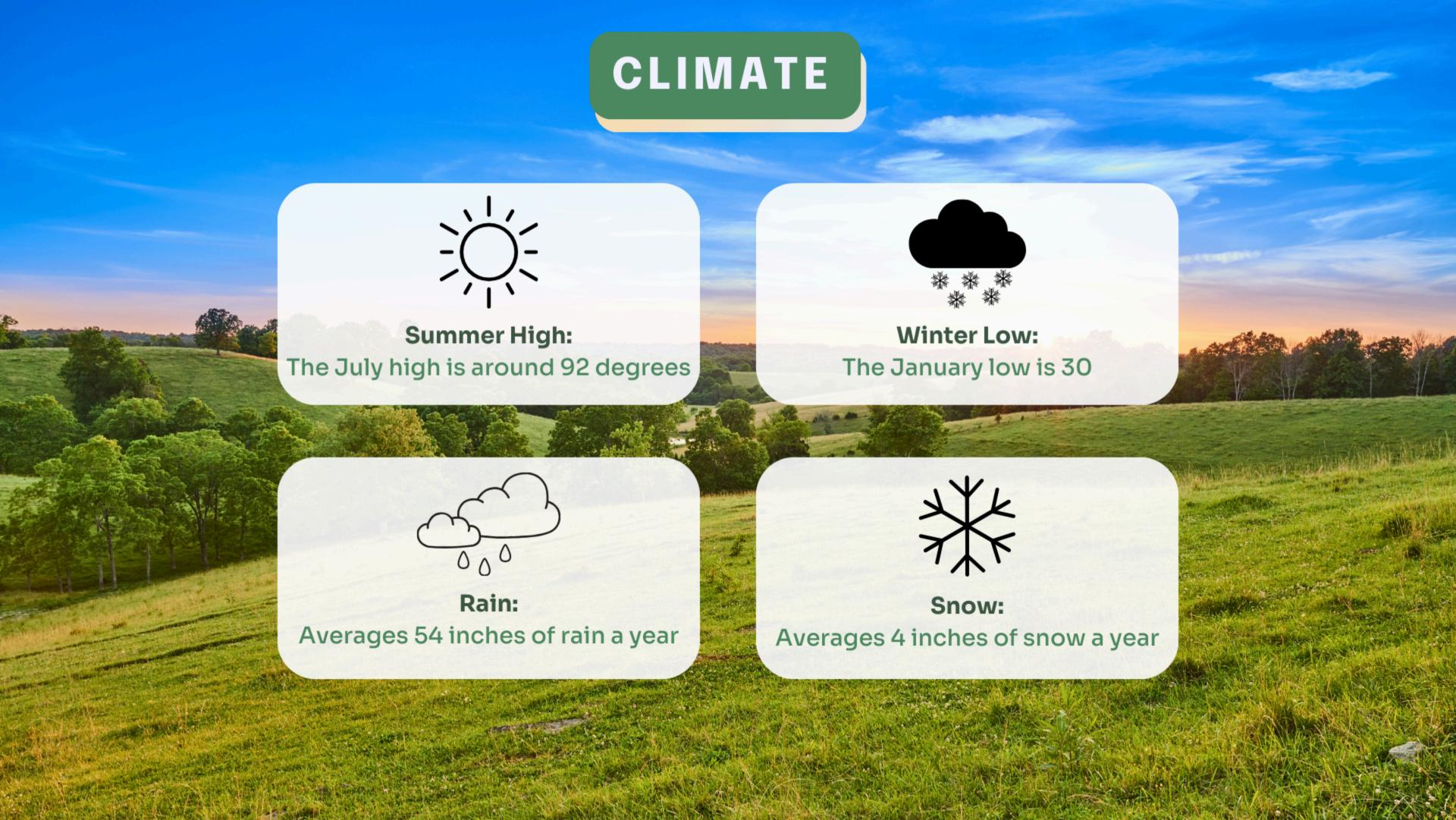
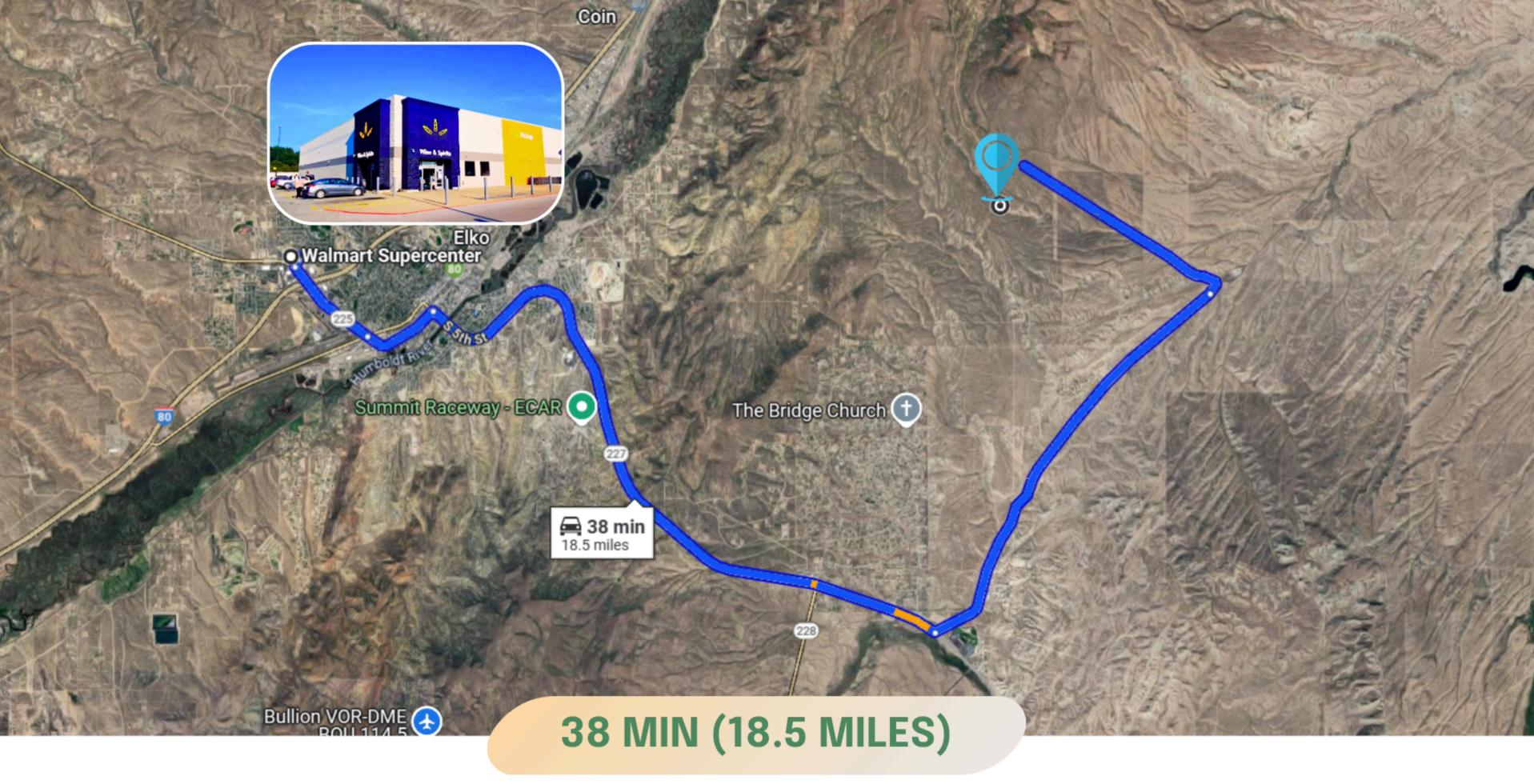


PROPERTY DETAILS

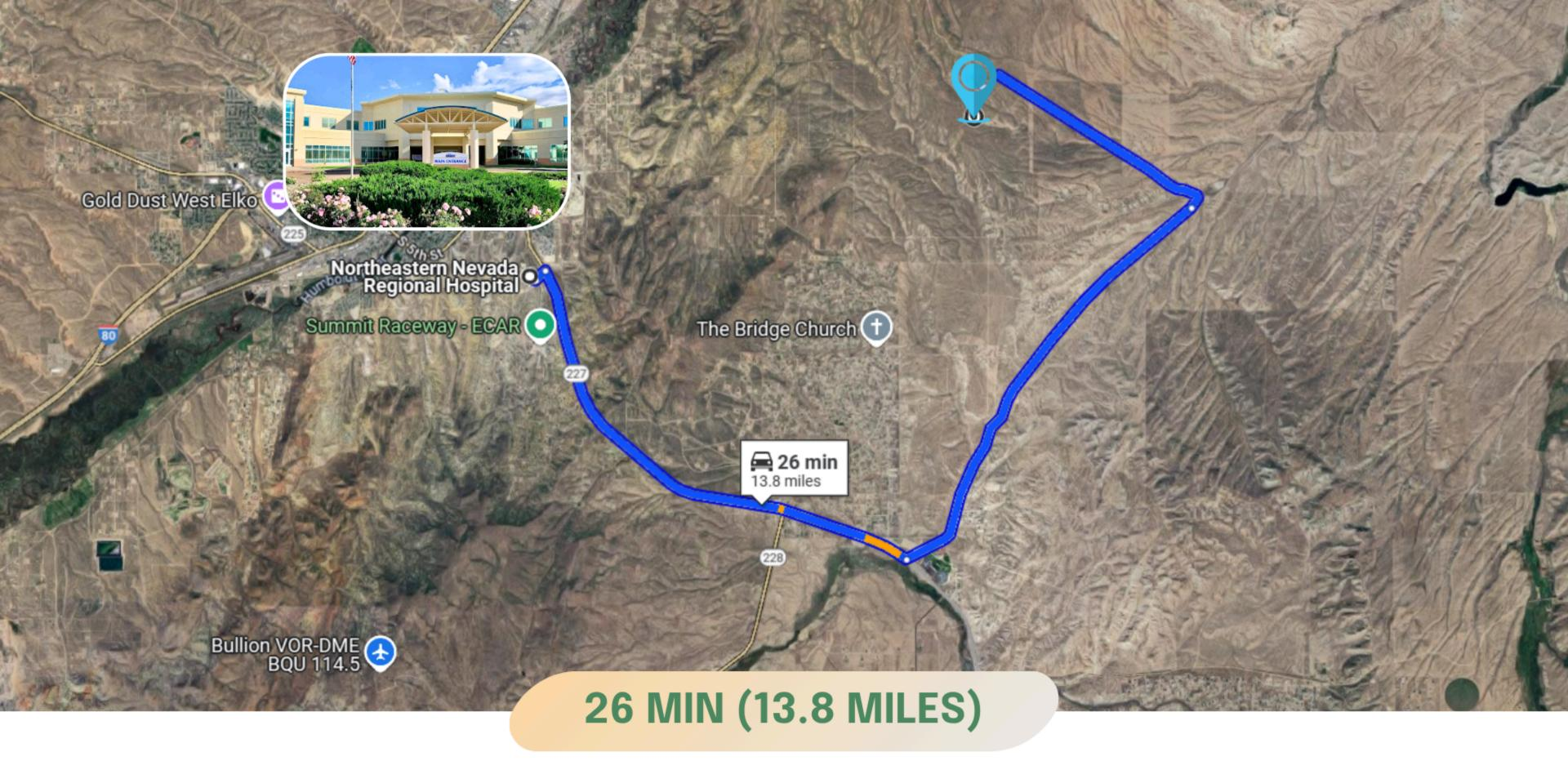
40.8485, -115.636

- APN: 031-015-001
- Size, Acres: 1.13
- GPS Coordinates: 40.8485, -115.636
- County, State: Elko County, Nevada
- Zoning: Agriculture Residential-AR
- HOA Fees: No HOA





THIS PROPERTY IS 38 MIN (18.5 MILES) TO WALMART SUPERCENTER IN ELKO, NV.




THIS PROPERTY IS 26 MIN (13.8 MILES) TO NORTHEASTERN NEVADA REGIONAL HOSPITAL IN ELKO, NV.

NEARBY AIRPORT



3D VIEW



3D VIEW







Q https://lifetimelandusa.com

YOU MAY ALSO REACHUS AT:

- **682-382-9719**
- sales@lifetimelandusa.com
- f Lifetime Land USA
- lifetimeland_usa

Our mission is to turn your dream of becoming a landowner into a reality.